

12/09/1990 Landsat Images

Original



11/29/2004





Methods

- NDVI Classification
- Layer Stack Composition

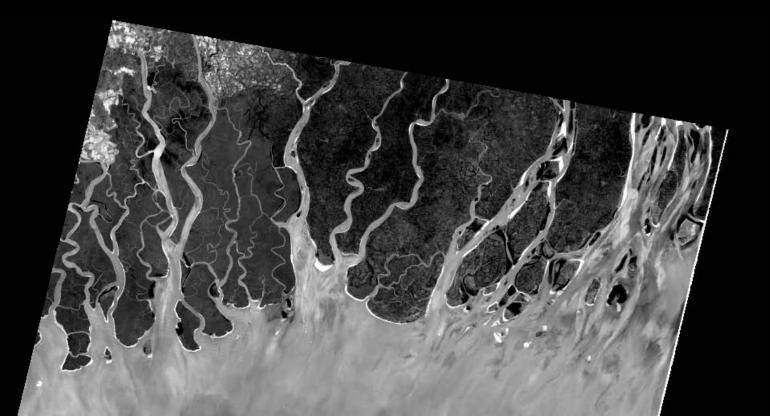




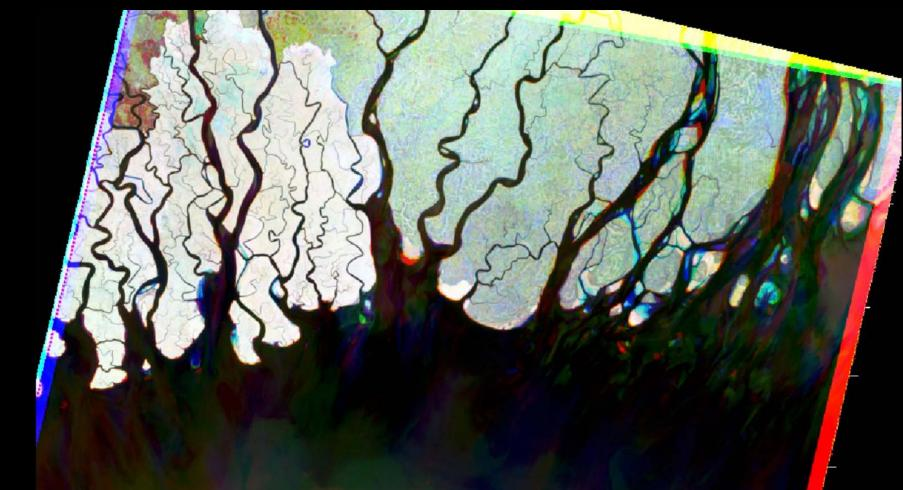
NDVI

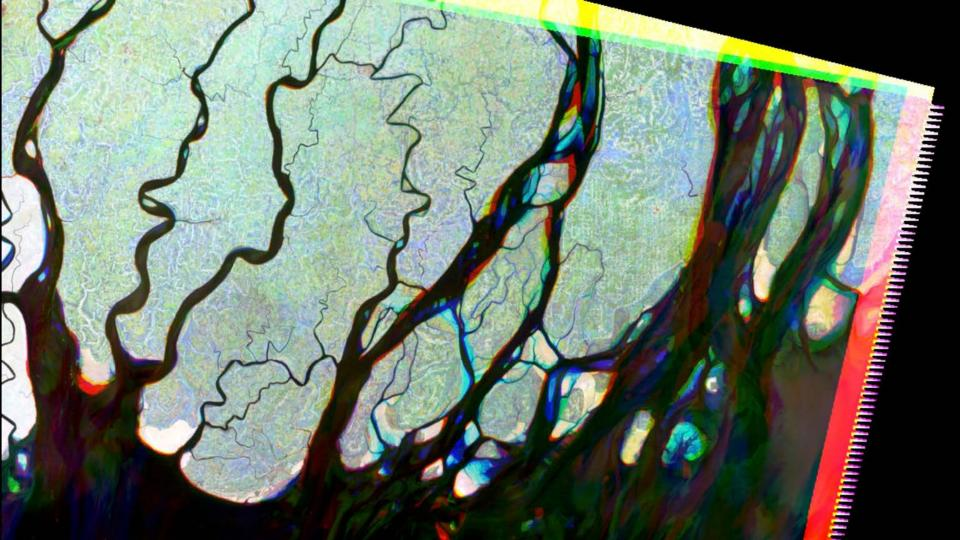
Rationale:

- White = overall net land loss
- Black = overall net land gain



Layer Stack Composite





Conclusions

- Hypothesis proven?
- Methods NDVI Classification, Layer Stack Composition
- Mangrove Forest vs rural settlements
- Considerations of results



